

Whatis planning for?

Our planning system should contain the tools we need to tackle the challenges of the 21st century

hen it comes to where we live and work, the real challenge we face is providing places where people can lead happier, healthier lives and have more control over what happens in their communities.

Worryingly, the Government's current approach in the Planning White Paper will not make this vision a reality. Instead, it prioritises short-term, inappropriate development ahead of local housing need and the natural environment.

We need a new approach. We need a Planning Bill that prioritises people and wildlife - one that helps to restore nature, can tackle the

"We need a Planning Bill that helps to restore nature, can tackle the climate crisis, and supports people's wellbeing."

climate crisis, and supports people's health and wellbeing.

As we emerge from the pandemic, the toll it has taken on people's mental and physical health is becoming clearer. Time and again people have told us that nature and accessible natural green spaces in Sheffield and Rotherham have given them so much during the pandemic. The Covid-19 crisis has shown what we truly value, which is why we need to put them at the heart of our recovery.

Almost half the population say that they are spending more time outside than before the pandemic. More than 9 in 10 agree that green and natural spaces are good places for mental health and wellbeing.

We need to plan for nature's recovery, and level-up access to nature, in the same way that we plan for built development.

Our planning system should ensure we're fit for the future, with stronger protections for nature and a new Wildbelt designation to protect land where nature can recover, alongside a legally binding target for access to nature.

By factoring this into the planning process up-front, we can secure better places for people to live and greater public confidence in new housing plans across the country.



Chief Executive



Liz Ballard



Contents

4 Our concerns

Where the Planning White Paper is falling short

8 What needs to happen Planning should be at the heart of nature's recovery

11 Nature Recovery Strategies The critical tool to inform how we plan all development

12 Protected for a reason The case for continuing to safeguard species

14 Wildbelt

A designation that would restore ecosystems to benefit us all

18 Access for all

Nature has to be reconnected with the places we live in

20 More democracy It's the only way to rebuild public trust in planning



Sheffield, where the City Council has declared a nature emergency and promised to deliver a Nature **Emergency Action Plan** 2 wildsheffield.com wildsheffield.com 3

The Planning White Paper - our concerns

The existing proposals will make a bad situation much worse

n Summer 2020, the Government published a Planning White Paper: Planning for the Future. The Prime Minister described its proposals as the most radical reforms to the planning system since the Second World War, and

made clear the intention to 'tear it down and start again'.

A successful planning system is crucial to helping build the homes we need, as well as securing the recovery of nature. And with nature now declining at a speed never previously seen, it is clear the

current planning system has flaws and needs updating.

But The Wildlife Trusts believe the proposed reforms will only make a bad situation much worse - failing nature, people, and local democracy. The next three pages explain why.



CONCERN

Current problems will get worse

The reforms are highly likely to increase nature's decline and fail to contribute to combatting climate change

The Planning White Paper sets out a data-driven, strategic approach to zonal planning which fails to properly integrate nature and weakens the protections that are available under the current system.

It proposes that land will be allocated to one of three areas: Growth, Renewal, or Protected. None of these areas provides a mechanism to support nature's recovery. The Paper also provides little detail on how adaptation and mitigation to climate change will fit into the planning Mountain hare system. Even the Protected area is A cold-adapted

simply protection as it is now protection that can be overriden by sufficient economic interest. The space that nature needs to recover isn't considered. Without the adequate evidence and data required to plan these areas, this approach risks increasing the loss of nature.

A proposed streamlining of **Environmental Impact** Assessments (EIA) and changes to wildlife protections pose a further risk by letting developers off the hook. EIA and Strategic

Environmental Assessment are vital tools to help decision makers understand the scale of heathland species, damage a development might do, and what steps need to be taken to minimise it. 'Streamlining' this process could mean

the impacts on nature are not fully assessed. Any changes must strengthen protections for nature, and be consulted on ahead of the publication of the Planning Bill to

ensure the impacts on nature are fully understood.

To minimise the amount that developers need to do to ensure nature is not damaged, the Government are establishing 'Species Conservation Strategies' for endangered species. This could mean developers would no longer worry about protected species on development sites, but simply pay a contribution to the wider conservation of the species. This approach is yet to be proven successful and could further threaten our most vulnerable species.

Finally, a review of the schedules of the Wildlife and Countryside Act, which list species protected from various harms, including development, is underway. If endangered and threatened species are removed, developers will not have to survey their sites for these species and take measures to avoid, mitigate or compensate for harming them. Removing protection from species that are still declining will simply hasten their journey to becoming critically endangered.







Number have declined hugely in recent decades



Slow worm

Bruce Shortland

Very vulnerable to predation by domestic cats

Pine marten Populations in England

are fragmented and

Terry Whittaker/2020VISION

Long-lived but very sensitive to habitat loss

Danny Green/2020VISION

CONCERN

Nature remains separate

The reforms in the Planning White Paper fail to integrate nature into people's lives

We know that people value living in places close to nature. Evidence shows that spending time in nature improves our mental and physical health.

Far from putting nature into people's lives, the Planning White Paper includes no suggestion of ensuring access to green spaces in the 'Renewal' areas where people already live.

There are strong sustainable development reasons for targeting a large amount of new housing in the 'Renewal' areas, but this risks a direct loss of accessible naturerich green space due to infilling and development on the edges of

towns and villages. Densification could increase pressure on existing sites and other indirect impacts on wildlife, unless new accessible green space is also provided.

Loss of green space will also reduce the ability of nature to help us adapt to climate change. Mitigation and adaption to climate change cannot just be allocated to specific zones; they need to be integrated across the planning system.

To create places where people can live and enjoy healthier lives, we need nature to be integrated into urban areas through innovative design and placemaking. This must ensure that there are enough green spaces for people to have proper access to naturee.



The reforms in the Planning White Paper undermine the democratic process For decades, The Wildlife Trusts in planning to shape the places are concerned that the reforms they might undermine the little opportunity to influence development proposals as they has been an essential way for people to have a voice when

developments could directly affect them. It is also a vital mechanism through which The Wildlife Trusts help to get the best possible outcomes for wildlife. The proposals remove some of the ways in which people engage in the planning system. For most development, there would

be only one point at which people can have a say: during the preparation of the local plan.





have worked with national and local government, businesses and local communities to influence planning and development to achieve better outcomes for people and wildlife. We welcome the intention to make it easier for people to get involved where they live and work. But we might fail that intention. Instead democratic process and provide individual development proposals. The chance to comment on specific pass through the planning system

6 | wildsheffield.com

Increased pressure on

pattern across the UK

green space is a familiar

What needs to happen?

We believe planning reform should consist of five actions. Over the next 14 pages we explain them

"With the climate

and nature crises,

we need a planning

system that enables

us to live within our

environmental

limits."


he English planning system has been in place for over 70 years. During this time, it has been tested and fine-tuned to meet many of the aims we need it to achieve. Where it has failed. it was often not the system itself but its use.

However, like any long-running system, it needs to be reviewed and updated. And it was never designed to tackle the climate and nature crises.

With nature now declining at a speed never previously seen and global temperatures continuing to rise, we need a planning system that enables us to live within our environmental limits.

The Dasgupta Review has made clear that if we continue with environmentally costly development, future generations will be picking up the bill.

Our planning system should deliver truly sustainable development. We need affordable and sustainable housing where people can enjoy the beauty of nature on their doorstep.



Published in February 2021, the Dasgupta Review showed that business as usual was over



To finally turn the tide on nature's decline, it's essential that we plan for its recovery.

The planning system should play a crucial role in achieving this - mapping out where nature still survives, and where it needs more space to recover through investment in a Nature Recovery Network. By avoiding damage to these critical places, we can make sure that as we build we can also leave nature in a better state than we found it.

There are already changes underway that can help this happen.

Recovery Strategies (see over the page) to be prepared everywhere, deliver a net gain for biodiversity. work for nature.

The Planning Bill must make it a legal requirement for Local Planning Authorities to contribute

> to the implementation of Local Nature Recovery Strategies, and to act in accordance with them when making land use planning decisions, including when considering planning applications. The Local Nature Recovery Strategy maps

should be used to inform any zonal planning, helping to decide where planning areas are located. Nature should be integrated into all areas, protected where it already exists, and new sites created for nature's recovery.

Local Nature Recovery Strategies have the potential to play a vital role in planning the

Action 1 continued over the page

There is no reason why a kingfisher should not be an everyday sight

Action 1 continued

recovery of nature, as well as saving money for local authorities by helping to coordinate biodiversity net gain funds and avoiding costly conflicts. However, without a clear duty to use them, funding could be wasted in creating strategies that are then ignored in land-use planning decisions.

Truly sustainable development

All development should adhere to the mitigation hierarchy (see box

"All development must play a part in resolving the nature crisis. This needs urgent clarification in the Planning Bill."

Large tracts of land, including this Peak District moorland, must be managed to absorb carbon, not emit it on the right) and be required to deliver a net gain for biodiversity.

The Environment Bill will require Nationally Significant Infrastructure Projects (NSIPs) and all development for which planning permission is needed to apply Biodiversity Net Gain. This means improving biodiversity by at least 10%, and leaving nature in a better state than before.

Biodiversity Net Gain has the potential to be very beneficial for wildlife but there are exemption provisions and not all development is covered. It is unclear the extent to which net gain will be required on the increasing amount of development which is considered permitted development, and therefore does not need further planning permission. This urgently needs clarification in the Planning Bill. All development must play a part in resolving the nature crisis.

Mitigation hierarchy: the starting point for any development

If a development will badly harm biodiversity, it should move to a site with less harmful impacts, adequately mitigated if this is not possible, or, as a last resort, compensated. All development should deliver net gain.

1. AVOID

Prevent damage to biodiversity by locating developments in the right place and ensuring good early design.

2. MITIGATE

Minimise biodiversity loss, integrate new habitat into design, use best practice to reduce construction impacts.

3. COMPENSATE

As a last resort, compensate for the remaining impacts.

FOR ALL DEVELOPMENTS BIODIVERSITY NET GAIN

Net gain must be additional to steps 1-3, only used once the impacts have first been avoided, mitigated and compensated.
All development must enhance biodiversity, even where no damage to nature occurs.


Local Nature Recovery Strategies: The critical planning tool

Local Nature Recovery Strategies will form the foundation for a Nature Recovery Network. They are to be developed in all areas, with local partners, to identify what and where the priorities for nature are in that area. They are the means of translating national policy into

local delivery, helping to target habitat creation for net gain and natural solutions to climate change, and addressing the health inequalities stemming from lack of access to natural green space. We are planning to develop a Local Nature Recovery Strategy for South Yorkshire.

Sheffield State of Nature 2018

Published in 2018, the Sheffield State of Nature report was our own local report to assess how Sheffield's wildlife and wild places are faring. The report showcases the wide variety of habitats that Sheffield boasts, from moorlands and uplands in the west, through to grasslands and farmlands, rivers and reservoirs in the district's centre, to a wooded and green urban landscape in the east. This mosaic of habitats has the potential to support a rich diversity of species. As well as showcasing the city's impressive array of natural habitats, the report highlights a pressing need to do more to protect local wildlife whilst recommending ways to achieve this. Find out more and download the report at wildsheffield.com/sheffieldstate-of-nature



10 | Wildsnemeld.com

Maintain existing protections

Nature protection policies and standards must not be weakened. If they are, they will simply accelerate nature's decline

hen development does take place, it is vital that the impacts on nature are fully assessed, using accurate and robust information, so that it does not worsen nature's decline.

We currently have insufficient information to make reliable and evidenced decisions on the presence of habitats and species across any local authority. The proposals in the White Paper rely on an unrealistic assumption that there will be adequate environmental data, without further survey. Effective strategic planning requires a full programme of investment to establish high quality ecological data.

However, strategic data alone will not provide the site-level detail to enable impacts to be properly considered. Without accurate knowledge of the habitats and species on site, schemes such as Biodiversity Net Gain will not work.

The Planning Bill must, therefore, retain the requirement for ecological survey at the time an individual development is put

forward for planning permission.

The Government should maintain and strengthen sites (eg SSSIs, Local Wildlife Sites), and species protections in the planning system. Safeguards through the Wildlife & Countryside Act Schedules should be kept unless it can be demonstrated that species have reached favourable conservation status and no longer benefit from legal protection.

Alongside this, the process for Environmental Impact Assessments (EIAs) should be enhanced and consistently applied to all levels of decision making. To confront the scale of the crisis nature faces, EIAs should recognise impacts on locally important biodiversity; impacts on potential strategic opportunities for nature's recovery; and how the development will deliver a net gain for biodiversity.

Environmental data must also be improved so that we can properly assess impacts of Local Plans and the cumulative impacts of programmes of projects.







he Government has committed to protecting 30% of land for nature by 2030. This will require creation of significant new areas of habitat, through public and private investment, such as Biodiversity Net Gain and Environmental Land Management grants.

Protecting these areas from damaging development in the future is an essential requirement for achieving the Government's ambition.

Currently, these areas have little protection. Though they are on a journey towards high biodiversity value, they do not yet meet any current criteria for protection from damage or loss. To give these sites

"To give these sites a chance of contributing to nature's recovery they must be protected now, rather than later."

a chance of contributing to nature's recovery they must be protected now, rather than waiting until results have already been achieved.

To secure the future of the land where we are making more space for nature, we need a new designation. Wildbelt should be a robust and permanent designation that will protect land in the process of being managed to bring nature back, and speed up the creation of the Nature Recovery Network in England.

Wildbelt proposals should be included in the forthcoming Green Paper on nature. Sites should be identified as part of the Local Nature Recovery Strategy process, with recommendations made to Defra for designation.

The Planning Bill should require the recognition of Wildbelt sites in Local Plans, and the provision of policies in the National Planning Policy Framework that would set a presumption against development.

Owlthorpe: A potential Wildbelt site

Owlthorpe Fields in Sheffield was allocated for housing in 1998 when they were arable fields. The fields were split into five sites, two of which had housing built upon them in 1999, but the remaining three sites were left for more than 20 years. The fields have naturally revegetated from two adjacent Local Wildlife Sites over more than 20 years, increasing the size and value of the space for nature; they are nature recovery sites in action. The fields are also of tremendous value as green, nature-rich places for local people, as highlighted by Owlthorpe Fields Action Group. An application to build houses on one of the remaining sites was refused by Sheffield City Council's planning committee in June 2020 for a number of reasons. The developer then successfully appealed the decision which was overturned by the Planning Inspector, so the development is now going ahead.

The fields are a great example of a site that could be allocated as Wildbelt – a proposed new land designation that The Wildlife Trusts are calling for, specifically to allow nature to recover and to protect it during recovery. If places like Owlthorpe Fields could be designated as Wildbelt, they would have some protection from development and contribute to 30% of land great for nature by 2030.





14 | wildsheffield.com wildsheffield.com

Inat's in a Indial

Over the past three years we've been improving the Woodhouse Washlands nature reserve by creating a network of new ponds and ditches, and undertaking a river restoration project on the Rother. Additionally we managed the grasslands with a mixture of conservation grazing and traditional hay meadow management. All of this work has had benefits to a range of dragonfly, butterfly and moth species. Dragonfly Surveys were carried out at Woodhouse Washlands as part of the Data for Nature project and 15 species of odonata were recorded on site following the works.

> This photo from 2018 shows how the River Rother was straightened on the site in the 1950s. Now, three in-channel berms have been installed to diversify flow in the canalised river, reducing local flood impact and improving habitat for fish breeding, making this area more habitable for them.

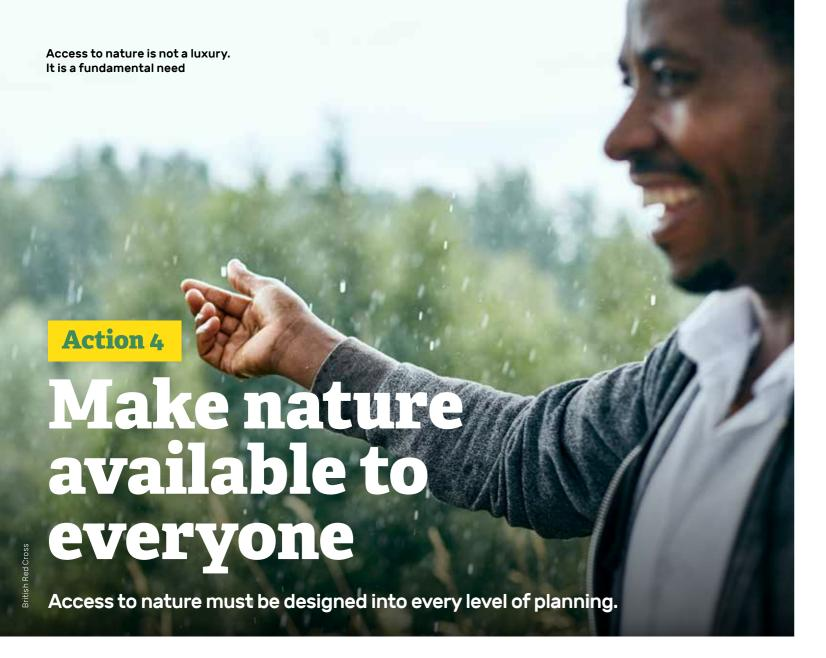
Three new ponds created for the protected species great crested newt,

which already breed on the reserve. In addition to the project having a positive impact on wildlife it has also engaged the local community; installing a new pond dipping platform, running a series of family-friendly wildlife sessions and erecting an information panel for visitors to the nature reserve.

The riverbanks have been re-graded to prevent erosion and 200 native trees have been planted by volunteers - they will provide food and shelter for breeding birds and

will also provide some shading of the river to provide extra resilience against the impacts of climate change.

Two earth bunds on the floodplain have been created to hold back surface water, reducing flood impact and forming shallow pools in winter and spring for waterfowl and wading birds, such as lapwing and snipe.



vidence shows that access to good-quality green space is linked to improvements in both physical and mental health, as well as lower levels of obesity.

However, access for deprived areas, and for areas with higher proportions of minority ethnic groups, is deeply unequal.
Currently, people who live in deprived areas are nine times less likely to have access to green spaces. To reduce health inequalities and relieve pressure on the NHS, our planning system must level up access to nature.

The Planning Bill must set a legally-binding target for access to nature, with all Local Planning Authorities being required to report progress towards this target annually. The target should not

simply be linear but take into account the way people can actually get to green space, avoiding barriers such as railway lines and major roads. It should include a measure of inclusivity – natural green space should be physically accessible and inclusive to everyone.

Planning should ensure people

"To reduce health inequalities and relieve pressure on the NHS, our planning system must level-up access to nature."

live healthier and happier lives. This means integrating nature into all development zones and ensuring strategic plans consider the changing environmental factors that exacerbate health inequalities.

Indices of deprivation should include existing access to nature, flood risk and urban heat factors. This would allow Local Nature Recovery Strategies to spatially map and prioritise action to create space for nature, where it would also provide multiple benefits and help to tackle the impacts on communities of the climate, nature and health inequality crises.

Local plans and strategic health assessments must identify where access to nature is poor and take action to improve it, enabled through a planning system that works for both people and nature.

Nature: tackling the mental health pandemic



120mins

Spending at least two hours a week in nature is associated with good health and wellbeing.



20mins

Children exposed to green spaces for 20 minutes a day engage in five times more physical activity.



3 times

People with easy access to nature are three times as likely to be active as those who do not have access.



9 in 10

People agree that green and natural spaces should be good places for mental health and wellbeing.



Friendly

Research shows that street-level greenery improves residents' social interaction



46%

Almost half the population say that they are spending more time outside than before the COVID-19 pandemic.



18 wildsheffield.com wildsheffield.com

Improve community

engagement

People must be able to engage with the planning system at the point where

it is meaningful to them

ufficient clear information must be available to ensure understanding of the impacts of development on nature and on local communities. It is vital that communities are made aware in consultations of all the issues and opportunities they face - including those linked to the climate and nature crises.

The Planning Bill must enable the public to support or challenge development when the actual proposals come forward, and their impacts become evident.

Local knowledge is invaluable. It can provide decision makers with information to understand the impacts and opportunities of the development for communities and the environment, as well as ensuring developments best suit the needs of local people and future communities.

The planning system should also retain independent examination of the Local Plan and the right for the public and other local stakeholders to be heard at the examination process. Self-assessment by Local Authorities would not give local people confidence that contentious issues had been fairly addressed.

There should be meaningful consultation on all aspects of planning reform, with Government prepared to act on the advice of all sectors and stakeholders.

"The Planning Bill must enable the public to challenge or support development when proposals come forward."



Good house, bad house

ollowing the five actions set out in this report will give us a modern planning system that is fit for purpose. It will enable us to take great strides towards achieving our climate and biodiversity targets, whilst also facilitating the creation of vibrant community spaces and the building of much-needed homes for the future. But what should these homes look like?

"Developments must be consistently low carbon, nature-rich, resilient, healthy, well-designed and beautiful by 2025".

Whether it's constructing new homes from scratch or retrofitting existing buildings, housing must reflect the 21st century challenges we are facing. House builders must pledge to deliver "places and developments that are consistently low carbon, nature-rich, resilient, healthy, well-designed and beautiful by 2025".

This will mean ensuring that new homes are constructed using

The average modern estate house should be better built, lower carbon and more wildlife friendly

durable materials that do not have high carbon or environmental footprints, such as reclaimed supplies and timber from sustainably managed forests.

Homes fit for the future will need to be extremely energy efficient, with excellent insulation, highquality glass windows and rooftop solar panels where possible. Installing passive cooling features and making sure homes are wellventilated in the summer months will make them more resilient to our warming climate. Rainwater harvesting and sustainable urban drainage would also allow water to be managed more efficiently and could create additional habitats for wildlife.

Encouraging wildlife back into our neighbourhoods will bring multiple advantages, helping to deliver biodiversity net-gain and boosting

the health and wellbeing of residents. Designing bat roosts and bird boxes into buildings, installing green roofs and planting urban trees and hedgerows would go a long way in helping to provide quality homes for both people and wildlife.

For more information on how to build housing in a nature-friendly way, see UK Housing: Fit for the Future? wtru.st/3n0bSHX



2. Poor quality windows

Cheap or hastily-fitted windows increase heat loss in winter and radiative heating in summer.

3. Lots of hard standing

Large areas of paving, Tarmac and concrete leaves nowhere

Current housing estates create a net loss for nature rather than a net gain.

5. No natural spaces

Residents don't get the multiple benefits associated with time in nature.

2. Rain capture

Rainwater harvesting allows more efficient use of water

3. Bird/bat bricks

Specially designed bricks provide homes for nesting birds and roosting bats

5. Passive cooling

Shading and convection systems keep homes cool in summer without power

6. Heat recovery

Ventilation with heat recovery technology

8. Heat pumps

Air source heat pumps provide efficient heating in a wellinsulated house.

9. Sustainable drainage

Gutter-fed ponds and larger systems buffer the effects of

Trees and hedgerows provide habitat and help to reduce flood risk

11. Local wild space

Widespread studies show that easy access to wilder spaces improves people's physical and mental health.

22 | wildsheffield.com wildsheffield.com | 23



1 Nature's recovery is at the heart of the planning system
All development should contribute to nature's recovery. Local plans must include a plan for a Nature Recovery Network, integrating nature into all areas and identifying where nature should be protected, development avoided, and where new space for nature needs to be created.

2 Nature protection must be strengthened, not weakened Assessments of environmental impact must take place before development is permitted. All plans and proposals must be informed by robust, accurate, detailed and thorough ecological data.

A new designation, Wildbelt This designation helps address the nature and climate crises by protecting land put into recovery for nature. This will ensure we can protect and manage at least 30% of land for nature by 2030.

Access to nature is designed into every community

Planning should enable the development of great places for

people to live and work. A legally binding target for access to nature would ensure everyone can receive the benefits nature provides, as well as addressing health inequalities.

People and local stakeholders can engage with the system
Local people can make their views heard at the point where it is meaningful to them, and sufficient, uncomplicated information is available so they can understand and respond to the impacts on nature and their local community.

Find out more about best planning practice

takeaction@wildsheffield.com







For nature, for everyone

